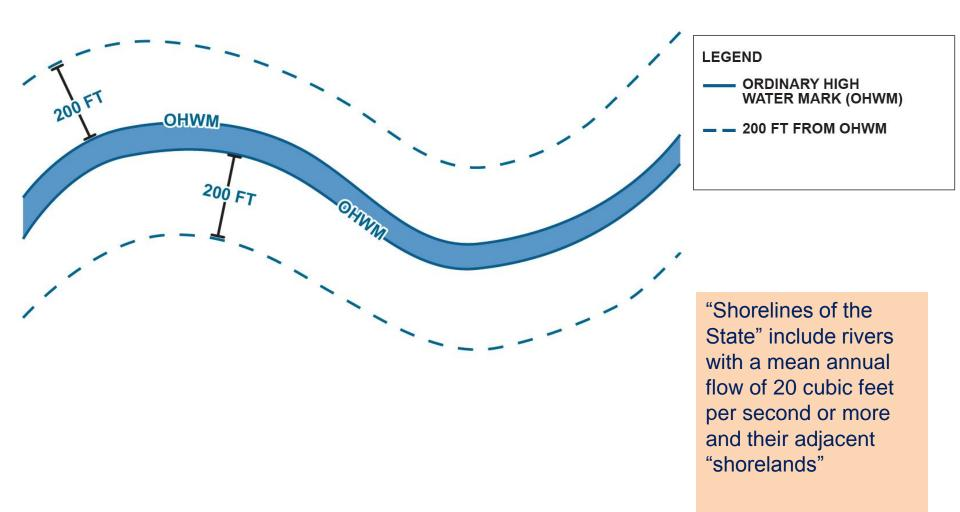


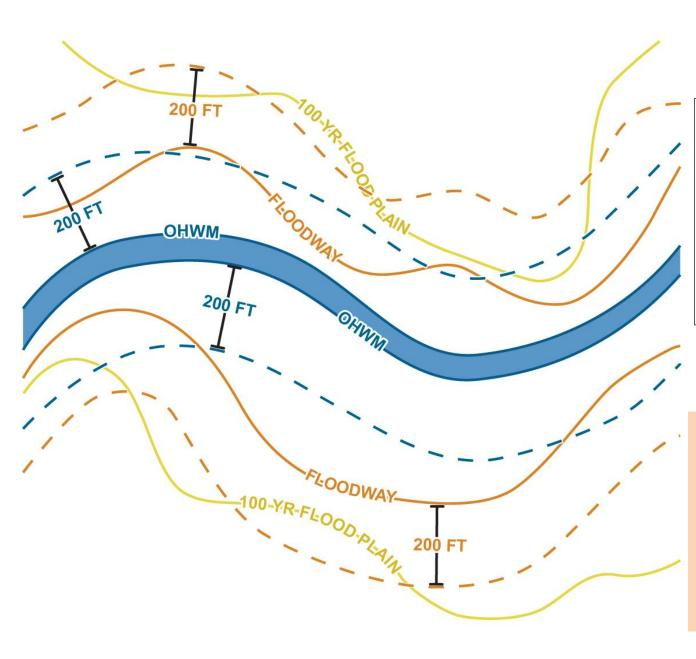
Kittitas County Shoreline Master Program Update


> Determining Shoreline Jurisdiction on Rivers

The following slides show how the area of shoreline jurisdiction is defined along rivers according to the Shoreline Management Act (RCW 90.58):

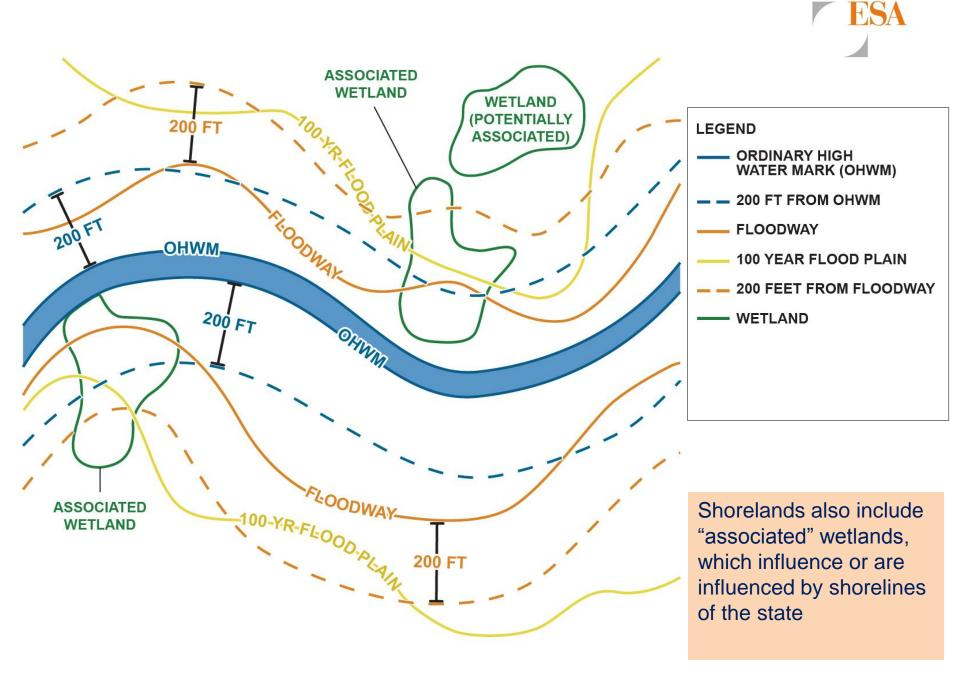
Shoreline jurisdiction includes the area extending landward 200 feet from the ordinary high water mark, plus floodways and contiguous floodplain areas landward 200 feet from the floodway, plus wetlands associated with these areas.

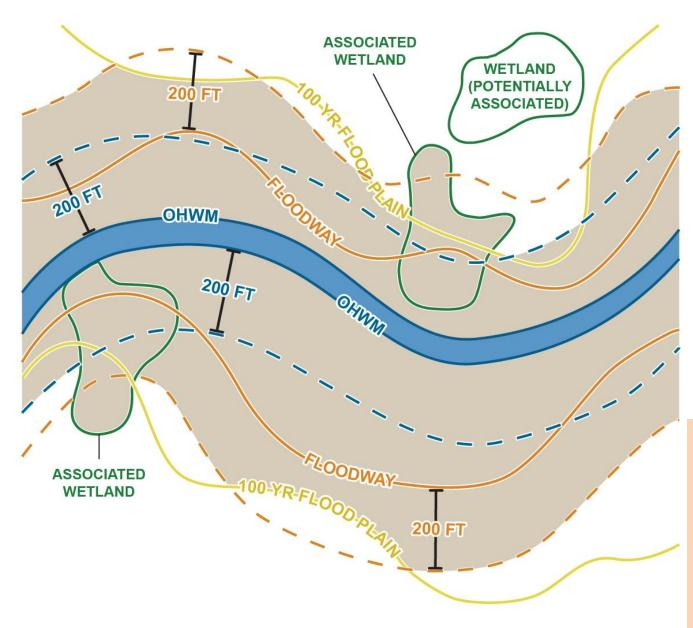






Shorelands extend 200 feet from the ordinary high water mark and include floodways and contiguous floodplains within 200 feet of the floodway







The shaded area shows the minimum jurisdiction of the Shoreline Management Act. Areas outside of this zone are not subject to shoreline regulations